

### **DISCLAIMER**

- This document contains forward looking statements. Forward looking statements are not based on historical facts, but are based on Nexus's current expectations of future results or events. These forward looking statements are subject to risks, uncertainties and assumptions which could cause actual results or events to differ materially from the expectations described in such forward looking statements. While Nexus believes that the expectations reflected in the forward looking statements in this document are reasonable, no assurance can be given that such expectations will prove to be correct. Matters as yet not known to Nexus or not currently considered material by Nexus, may cause actual results or events to be materially different from those expressed, implied or projected in any forward looking statements. Any forward looking statement contained in this document is qualified by this cautionary statement.
- The information contained in this presentation is for informational purposes only and does not constitute an offer to issue, or arrange to issue, securities or other financial products. The information contained in this presentation is not investment or financial product advice and is not intended to be used as the basis for making an investment decision. The presentation has been prepared without taking into account the investment objectives, financial situation or particular needs of any particular person.
- No representation or warranty, express or implied, is made as to the fairness, accuracy, completeness or correctness of the information, opinions and conclusions contained in this presentation. To the maximum extent permitted by law, none of Nexus Minerals Limited, its directors, employees or agents, nor any other person accepts any liability, including, without limitation, any liability arising out of fault of negligence, for any loss arising from the use of the information contained in this presentation. In particular, no representation or warranty, express or implied is given as to the accuracy, completeness or correctness, likelihood of achievement or reasonableness or any forecasts, prospects or returns contained in this presentation nor is any obligation assumed to update such information. Such forecasts, prospects or returns are by their nature subject to significant uncertainties and contingencies.
- Before making an investment decision, you should consider, with or without the assistance of a financial adviser, whether an investment is appropriate in light of your particular investment needs, objectives and financial circumstances. Past performance is no guarantee of future performance. The distribution of this document in jurisdictions outside Australia may be restricted by law. Any recipient of this document outside Australia must seek advice on and observe any such restrictions.
- In particular, this presentation does not constitute an offer to sell, or a solicitation of an offer to buy, securities in the United States or to any 'U.S. person' (as defined in Regulation S under the U.S. Securities Act of 1933, as amended ('Securities Act')). The securities referred to in this presentation have not been and will not be registered under the Securities Act or under the securities laws of any state in the United States. Securities may not be offered or sold in the United States or to, or for the account or benefit of, any U.S. person, unless the securities have been registered under the Securities Act or an exemption from registration is available.
- The information in the report to which this statement is attached that relates to the Pinnacles Mineral Resources based upon information compiled by Mr Mark Drabble, a Competent Person who is a member of The Australian Institute of Mining and Metallurgy and the Australian Institute of Geoscientists. Mr Drabble is a full-time employee of Optiro Pty Ltd, consultants to Nexus Minerals Limited. Mr Drabble has sufficient experience that is relevant to the style of mineralisation and type of deposit under consideration and to the activity being undertaken to qualify as a Competent Person as defined in the 2012 Edition of the 'Australasian Code for Reporting of Exploration Results, Mineral Resources and Ore Reserves'. Mr Drabble consents to the inclusion in the report of matters based on his information in the form and context in which it appears.
- The information in this report that relates to the Crusader Mineral Resource Estimate is based upon information compiled by Mr Adam James, a Competent Person who is a member of The Australian Institute of Mining and Metallurgy and the Australian Institute of Geoscientists. Mr James was a full-time employee of Nexus Minerals Limited at the time of release. Mr James has sufficient experience that is relevant to the style of mineralisation and type of deposit under consideration and to the activity being undertaken to qualify as a Competent Person as defined in the 2012 Edition of the 'Australasian Code for Reporting of Exploration Results, Mineral Resources and Ore Reserves'. Mr James consents to the inclusion in the report of matters based on his information in the form and context in which it appears.
- The information in this report that relates to Exploration Results, Mineral Resources or Ore Reserves is based on, and fairly represents, information and supporting documentation, prepared, compiled or reviewed by Mr Andy Tudor, who is a Member of the Australasian Institute of Mining and Metallurgy and the Australian Institute of Geoscientists. Mr Tudor is the Managing Director and full-time employee of Nexus Minerals Limited. Mr Tudor has sufficient experience which is relevant to the style of mineralisation and type of deposit under consideration and to the activity for which he is undertaking to qualify as a Competent Person as defined in the 2012 Edition of the 'Australian Code for Reporting of Exploration Results, Mineral Resources and Ore Reserves'. Mr Tudor consents to the inclusion in the report of the matters based on his information in the form and context in which it appears.
- The exploration results are available to be viewed on the Company website www.nexus-minerals.com. The Company confirms it is not aware of any new information that materially affects the information included in the original announcement. The Company confirms that the form and context in which the Competent Person's findings are present have not been materially modified from the original announcements of 13/10/2016, 7/2/2017, 6/9/2018, 20/9/2018, 16/10/18, 29/11/2018, 24/1/2019, 4/2/2019, 27/2/19, 15/3/2019, 2/4/2019, 9/4/2019, 16/4/2019, 18/4/2019, 29/5/2019, 8/7/2019, 28/8/2019, 8/10/2019, 21/10/2019, 27/2/2020, 13/3/2020, 21/4/2020, 29/6/2020, 15/7/2020, 16/7/2020, 24/7/2020, 13/8/2020, 28/8/2020, 1/8/2020, 5/10/2020, 19/10/2020, 2/11/2020 and 23/11/2020, 2/11/2020, 7/11/2020, 15/11/2021, 21/4/2021, 21/4/2021, 23/4/2021, 28/4/2021, 27/5/2021, 13/7/2021, 28/7/2021, 16/8/2021, 8/9/2021, 11/10/2021, 25/10/2022, 11/2022, 21/05/2022, 21/05/2022, 25/5/2022, 28/6/2022, 7/7/2022, 28/6/2022, 7/7/2022, 28/6/2022, 24/8/2022, 24/8/2022, 29/9/2022, 20/9/2022 and 24/10/2022.
- No Ore Reserves have currently been defined on the Pinnacles JV Gold Project, nor the Wallbrook Gold Project. There has been insufficient exploration and technical studies to estimate an Ore Reserve and it is uncertain if further exploration and/or technical studies will result in the estimation of an Ore Reserve. The potential for the development of a mining operation and sale of ore from the Pinnacles JV Gold Project or the Wallbrook Gold Project has yet to be established.

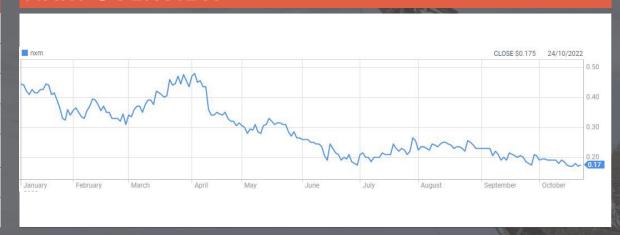
### ABOUT NEXUS MINERALS



### **CORPORATE OVERVIEW**

NEXUS MINERALS LIMITED	ASX: NXM
SHARES	318M
SHARE PRICE	A\$0.175
MARKET CAP	A\$55.6M
CASH (30/09/2022)	A\$9.8M
ENTERPRISE VALUE	A\$45.8M
TOP 20	27%

### **NXM OVERVIEW**



### **BOARD & MANAGEMENT**

CHAIRMAN	MR PAUL BOYATZIS	35 years equity markets and corporate governance
MANAGING DIRECTOR	MR ANDY TUDOR	37 years exploration geologist and management
NON-EXECUTIVE DIRECTOR	DR MARK ELLIOTT	40 years experience in the resource industry geologist
NON-EXECUTIVE DIRECTOR	MR BRUCE MALUISH	33 years experience as a mining professional
COMPANY SECRETARY	MR PHIL MACLEOD	30 years commercial experience

### NEXUSMINERALS

### COMPANY PROJECTS

### **TARGETING:**

### **WESTERN AUSTRALIA**

Large scale gold deposits in WA's Eastern Goldfields

### **VICTORIA**

Large copper/gold porphyry systems in Australia's premier geological terrain



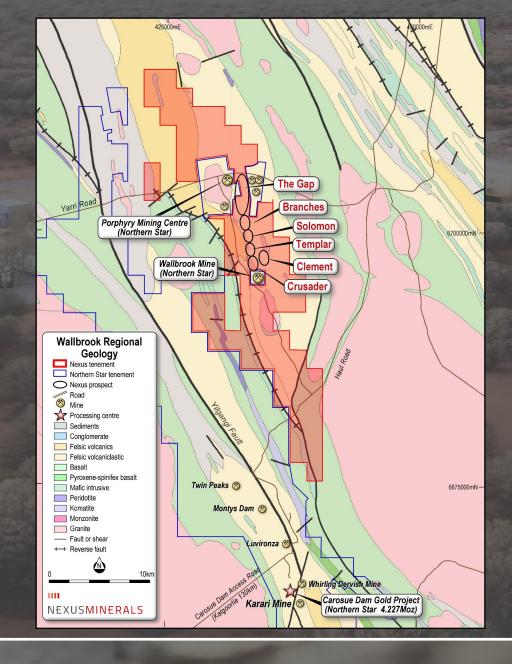
## COMPANY PROJECT WALLBROOK GOLD PROJECT

WESTERN AUSTRALIA/EASTERN GOLDFIELDS

- 140km northeast of Kalgoorlie in-between Northern Star's Carosue Dam Operations and Porphyry Mining Centre Operations
- Northern Star mining Porphyry Mining Centre sending ore to their Carosue Dam Operations 3.2Mtpa Mill – 35km to the south
- 250km² contiguous tenement package Some 50km strike of prospective geology
- Crusader Prospect to The Gap on granted ML's
- Geology and structural setting highly prospective for hosting gold mineralisation
- Largely unexplored landholding

### Multi Million Ounce Gold District - "The Right Rocks"

- Regional gold deposits are located
  - Proximal & Internal porphyry intrusions
  - Within altered intruded host rocks

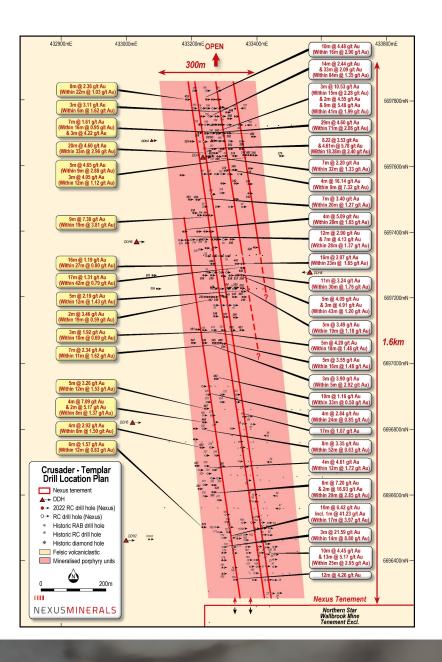


### CRUSADER-TEMPLAR PROSPECT

- Crusader-Templar = 1.6km strike mineralised corridor
- Mineralisation hosted in quartz porphyry / volcaniclastic units extensive alteration, silicification and stockwork veining
- 100% Nexus' owned and granted ML tenements
- Metallurgical testwork all positive high gold recoveries Oxide material 98% / Fresh material 97.6%
- Flora and Fauna survey completed no issues raised
- 70,000m RC drilling and 14,000m diamond drilling completed in 2022
- Mineral Resource Estimate on track for Q1 2023

### Recent significant intercepts include:

- Near surface to <100m oxide levels as seen in:</li>
   13m @ 3.63g/t Au (within 84m @ 1.35g/t Au from 9m)
- Transition levels at ~100 meters as seen in:
- 20m @ 4.60g/t Au (within 33m @ 2.96g/t Au from 110m)
- Deeper primary levels beyond 200m depth as seen in:
   4m @ 16.14g/t Au (within 9m @ 7.32g/t Au from 203m)



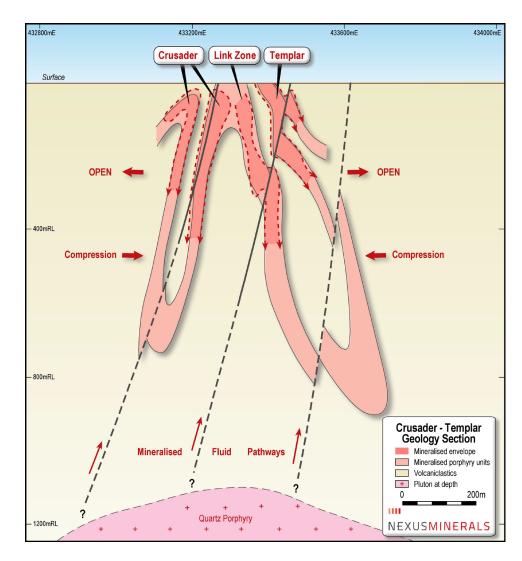
### **CRUSADER-TEMPLAR PROSPECT**

- ~14,000m Diamond Drill Program completed in 2022
- "Step Change" to geological understanding
- Gold mineralisation hosted in quartz porphyry units extensive alteration, silicification and stockwork veining

"The Right Rocks"



- Gold intersected in deeper "feeder" structures and shallower limbs / fold closures
- **Exploration geology model will be used to inform** future drill programs



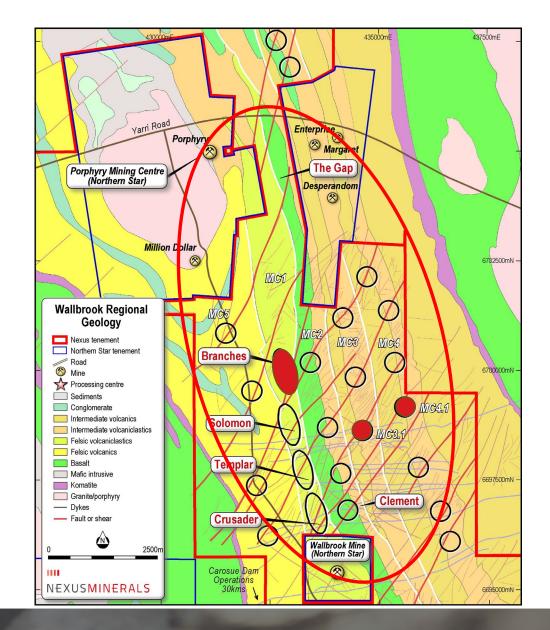
### REGIONAL EXPLORATION

#### Mineralisation is associated with:

Gravity Low Corridor + Mag low + NE structures

### **Exploration Completed**

- Ground Magnetic Survey
- Gravity Survey
- 5 Mineralised Corridors identified MC1 to MC5
- ~90% of 250km² tenement package yet to be explored
- Regional "Gold Camp" prospectivity confirmed with Branches discovery in 2022
- 10,000m Aircore drill program underway testing prospects MC4.1 and MC3.1



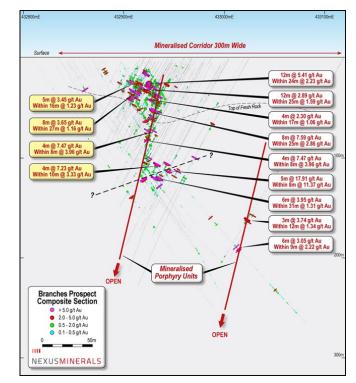
### **REGIONAL EXPLORATION**

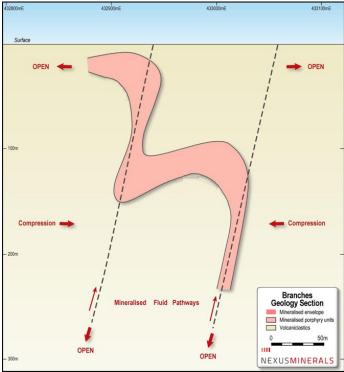
### **Branches Prospect – New Discovery**

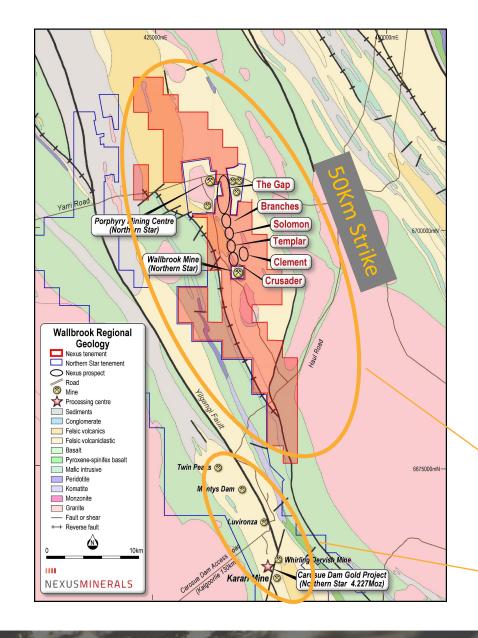
- > Recent RC drill results include:
  - 5m @ 17.91g/t Au (within 8m @ 11.37g/t Au from 118m)
  - **5m @ 5.45g/t Au** (within **36m @ 2.04g/t Au** from 43m)
  - **12m @ 5.21g/t Au** (within **24m @ 2.23g/t Au** from 25m)
  - **8m @ 7.59g/t Au** (within **25m @ 2.86g/t Au** from 43m)
  - **4m @ 7.23g/t Au** (within **10m @ 3.33g/t Au** from 115m)
  - **4m @ 7.47g/t Au** (within **8m @ 3.96g/t Au** from 73m)

### "The Right Rocks"









### PLANNED EXPLORATION ACTIVITIES DECEMBER QUARTER 2022

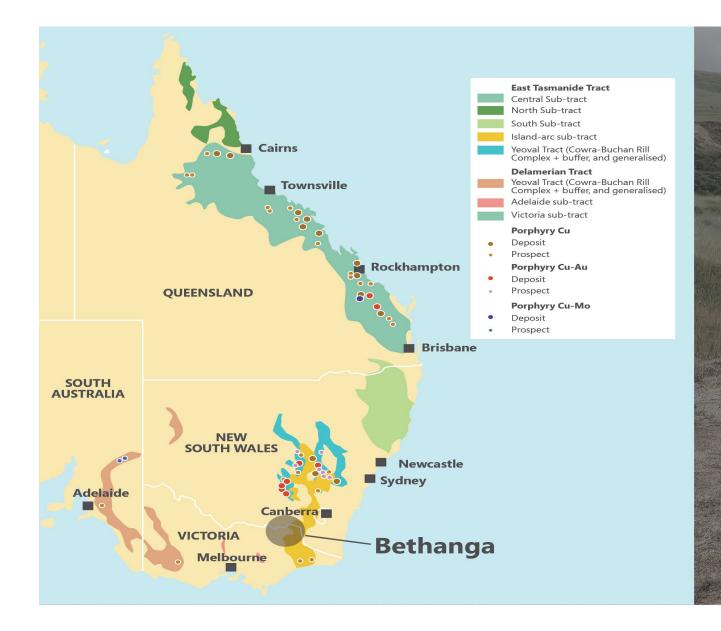
- Crusader-Templar Prospect
  - Mineral resource and geological modelling
  - RC drilling to expand resource base outside optimised pit shells & Infill drilling within optimised pit shells
  - Mineral Resource Estimate (MRE) = Targeted Q1 2023
- Branches Prospect
  - RC drill programs
  - Materially increase prospect scale along strike and at depth
  - Increase drill density to allow mineral resource and geological modelling studies to commence
- Regional Targets
  - Aircore drill testing priority targets along mineralised corridors MC1, MC2, MC3, MC4 and MC5

Nexus Minerals 'Corridor of Riches'

"The Right Rocks"

Northern Stars' Corridor of Riches'

Mineral Resources >4 Moz Gold - and Growing



# COMPANY PROJECTS BETHANGA PORPHYRY Cu-AU PROJECT

TARGETING = LARGE SCALE PORPHYRY
Cu-Au SYSTEM

- Exploration Tenements cover 194km<sup>2</sup>
- Located in Australia's premier Porphyry Copper-Gold geological terrain
- Same geological host as the world class Cadia-Ridgeway and Northparkes Porphyry Copper-Gold projects further north in NSW
- The project area is recognised by Geological Survey of Victoria as a region prospective for Porphyry Copper-Gold and VHMS mineralisation

### THE RIGHT ROCKS

- Historically mined for copper and gold at turn of the century (618t Cu and 118kOz Au at 39g/t)
- No exploration activity since 1987

### PORPHYRY Cu-Au FERTILITY ASSESSMENT

### **Completed**

- ✓ Project owned 100% Nexus Minerals
- ✓ Regional soil sampling program
- ✓ Regional geological mapping and litho-geochemical sampling
- √ Re-process and 3D inversion of regional aeromagnetic data
- ✓ Detailed soil sampling program

### **Underway**

- Detailed geological mapping and geochem sampling
- Ground magnetic survey

### **End of 2022**

Compile all datasets and complete Porphyry Fertility Assessment





### **SUMMARY**

### **WESTERN AUSTRALIA**

- Highly prospective and strategic landholding
- Crusader-Templar Prospect discovery in 2021
- Branches Prospect discovery in 2022
- Well funded & active gold explorer in multi million-ounce
   Au region largely underexplored landholding

### **VICTORIA**

- New project Bethanga Porphyry Cu-Au
- Bethanga Cu-Au fertility assessment underway

### Quality Projects

- 'The Right Rocks'
- Professional and Experienced
   Management Team
- Well Funded \$9.8 Million Cash on Hand

### **THANK YOU**

For further information please contact:

### **Mr Andy Tudor**

**Managing Director** 

**Telephone:** +61 8 9481 1749

info@nexus-minerals.com

Website: nexus-minerals.com

#### **NEXUS MINERALS LIMITED**

**ASX:** NXM PO Box 2803, **ABN:** 96 122 074 006 West Perth WA 6872

### **SUMMARY APPENDIX 1 JORC TABLES**

### Crusader Prospect Combined JORC 2012 Mineral Resource Estimate

		Indicated			Inferred					
	Tonnes (t)	Grade (g/t Au)	Ounce (oz)	Tonnes (t)	Grade (g/t Au)	Ounce (oz)	Tonnes (t)	Grade (g/t Au)	Ounce (oz)	Cut Off Grade g/tAu
Crusader Open Pit	1,222,000	1.18	46,000	908,000	1.19	35,000	2,130,000	1.18	81,000	0.5
Crusader UG	-	-	-	37,000	3.38	4,000	37,000	3.38	4,000	2
Crusader Total	-	-	1	1	-	ı	2,167,000	1.22	<u>85,000</u>	

#### Northern Star Ltd Carosue Dam Resource Table as at 29/8/2022

	Measured		Indicated			Inferred			Total Resources			
	Tonnes	Grade	Ounces	Tonnes	Grade	Ounces	Tonnes	Grade	Ounces	Tonnes	Grade	Ounces
NST ATTRIBUTABLE INCLUSIVE OF RESERVE	(000's)	(gpt)	(000's)	(000's)	(gpt)	(000's)	(000's)	(gpt)	(000's)	(000's)	(gpt)	(000's)
CAROSUE DAM GOLD PROJECT												
Surface	3,794	1.6	195	22,687	1.7	1,217	10,467	1.6	522	36,947	1.6	1,934
Underground	7,583	3.0	727	12,685	2.5	1,036	5,977	2.9	473	26,244	2.7	2,235
Stockpiles	2,526	1.8	58	-	-	-		-	-	2,526	1.8	58
Gold in Circuit	-			-								-
Sub-Total Carosue Dam	13,903	2.2	980	35,371	2.0	2,253	16,444	2.1	995	65,718	2.1	4,227

#### Northern Star Ltd Carosue Dam Reserve Table as at 29/8/2022

	F	roved		Pr	obable		Total Reserve			
NST ATTRIBUTABLE RESERVE	Tonnes (000's)	Grade (gpt)	Ounces (000's)	Tonnes (000's)	Grade (gpt)	Ounces (000's)	Tonnes (000's)	Grade (gpt)	Ounces (000's)	
CAROSUE DAM PROJECT										
Surface	588	1.2	23	15,996	1.5	768	16,584	1.5	791	
Underground	4,019	3.0	392	6,124	2.7	527	10,143	2.8	919	
Stockpiles	2,526	1.8	58	-	-	-	2,526	1.8	58	
Gold in Circuit		-	7		-			-	7	
Sub-Total Carosue Dam	7,133	2.1	481	22,120	1.8	1,295	29,252	1.9	1,776	

